



PROPOSED VIEW FROM FATHER CONNOLLY WAY

**KEY MAP** 

VIEW FROM FATHER CONNOLLY WAY SOUTH

VIEW FROM FATHER CONNOLLY WAY NORTH

Copyright of Turley and Arrow Architects ApS Existing wall to be demolished Existing wall to be retained

Existing wall to be retained

CLIENT
Louth County Council

Westgate 2040, Drogheda

Demolition Plan - Section of Wall Along Father Connolly Way

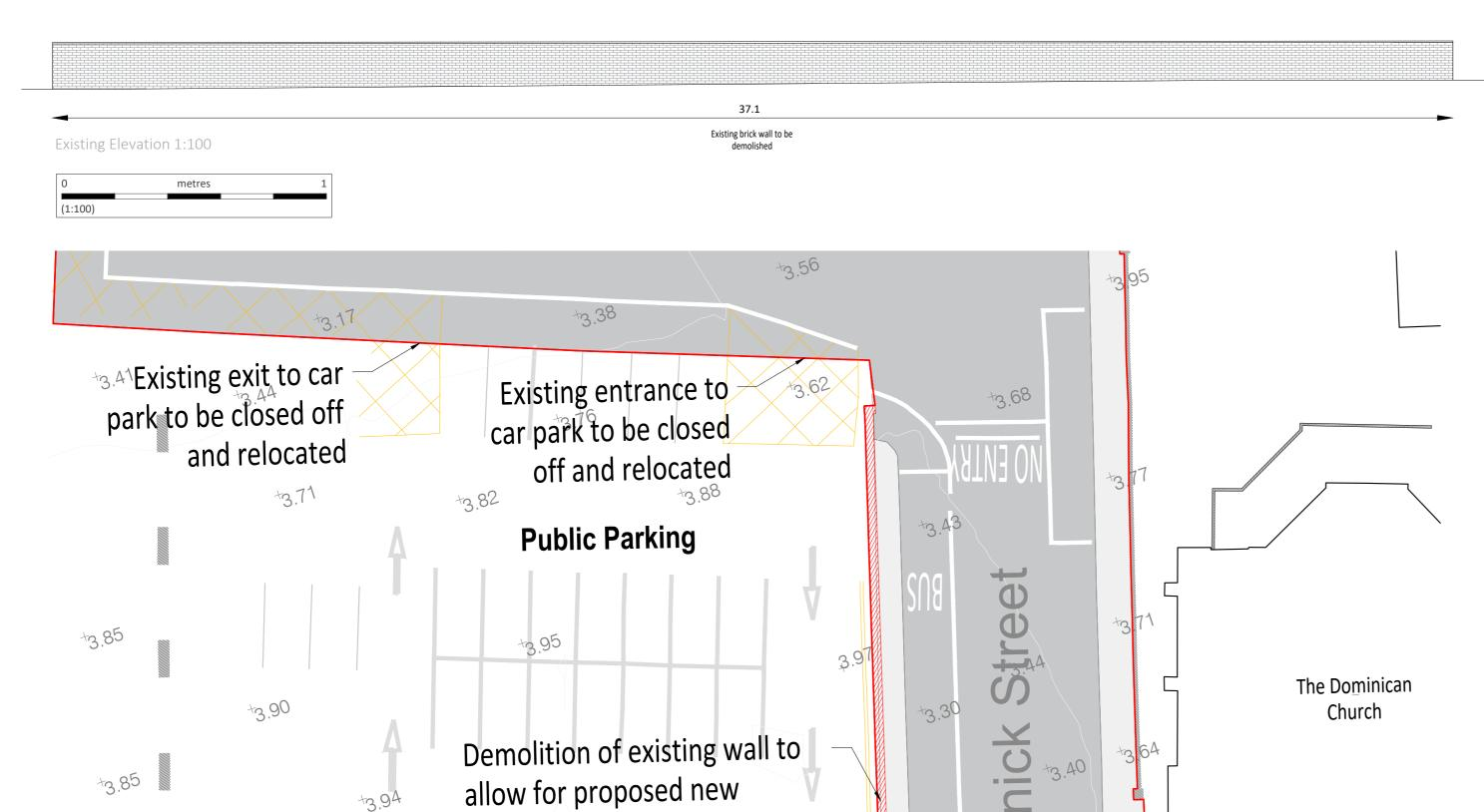
PROJECT NUMBER LOUB3004 DRAWING NUMBER AUTHOR LOUX3001-P-000-108-A

DATE 28.08.2023 As noted @ A2

ADDRESS

ARROW Nørre Farimagsgade 13, Mezz. Th. 1364 Copenhagen K Turley 40 Queen Square, Bristol BS1 4QP

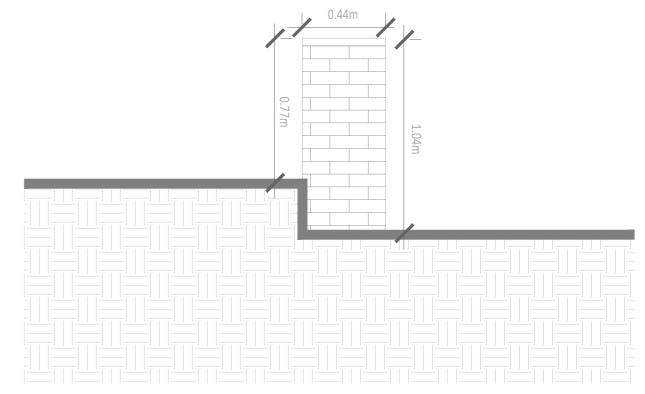




entrance to existing car park at

replaced with green buffer. 3.95

Dominick Street. Wall to be



Existing Section 1:20





Existing wall along Dominic Street Car Park

## CLIENT DRAWING NUMBER **AUTHOR Louth County Council** AW LOUX3001-P-000-109-A **STATUS REVISION PROJECT Final** Westgate 2040, Drogheda DATE **SCALE** As Noted @A2 **DRAWING** September 2023 **Demolition Plan ADDRESS Wall along Dominick Street**

Turley

Bristol

BS1 4QP

40 Queen Square,

**Copyright of Turley** 

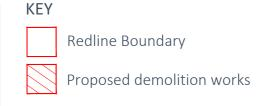
(1:200)

This drawing is for illustrative purposes only and should not be used for any construction or estimation purposes. To be scaled for planning application purposes only. No liability or responsibility is accepted arising from reliance upon the information contained within this drawing.

+3.67

Includes Ordnance Survey Ireland data reproduced under OSI Licence

number 2023/30/CCMA/LouthCountyCouncil. Unauthorised reproduction infringes Ordnance Survey Ireland and Government of Ireland copyright. © Ordnance Survey Ireland, 2023 Ordnance Survey Sheet No's 2319\_11 & 2319\_16



to 65

PROJECT NUMBER LOUB3004