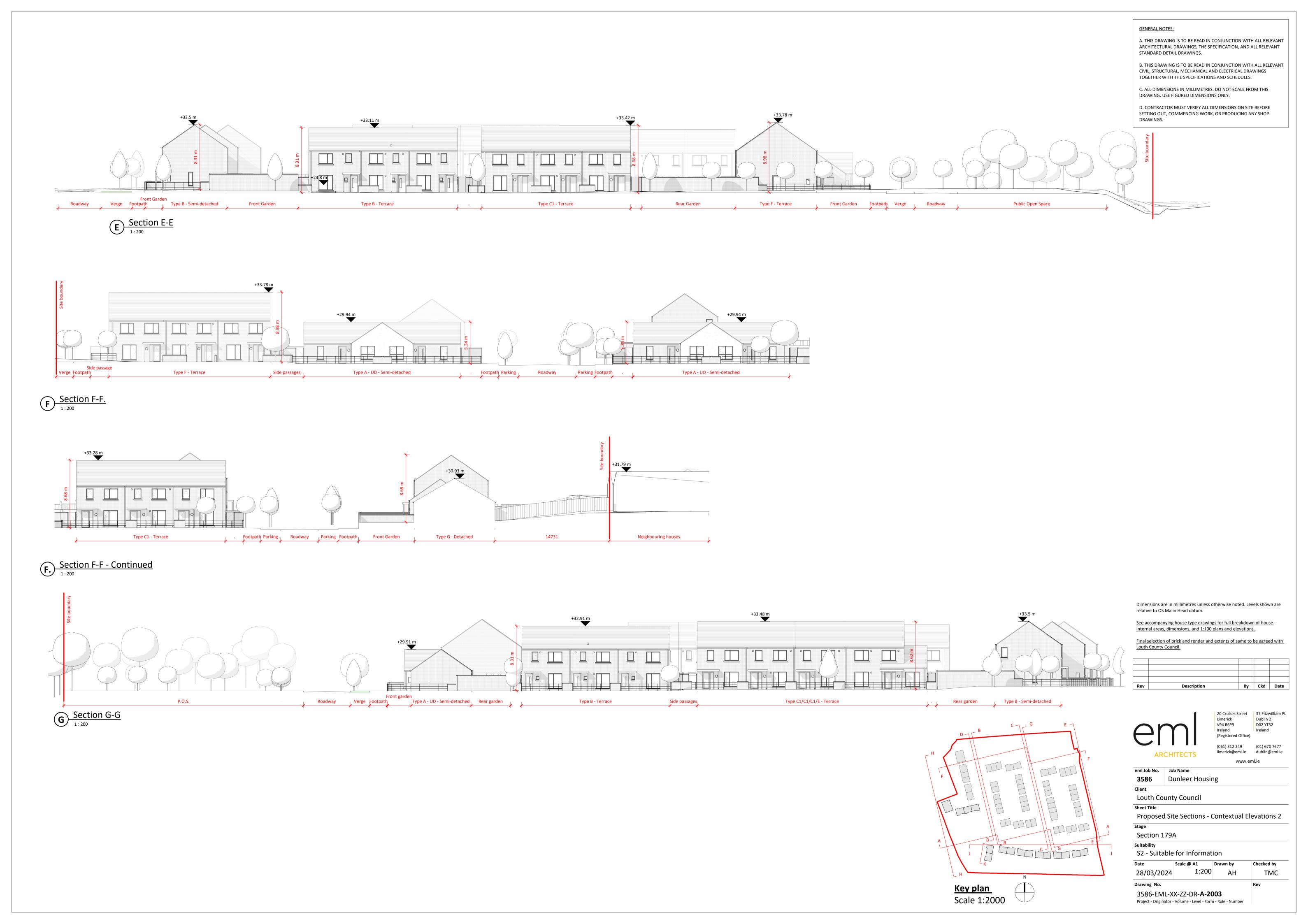
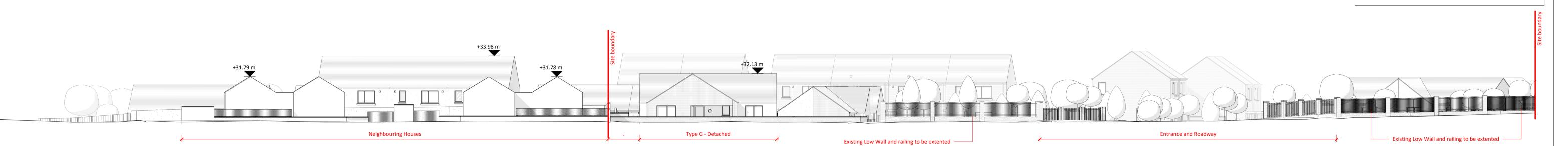


GENERAL NOTES:

STANDARD DETAIL DRAWINGS.

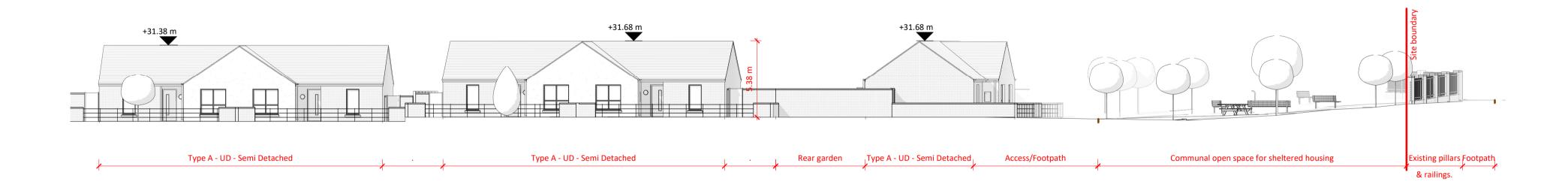
A. THIS DRAWING IS TO BE READ IN CONJUNCTION WITH ALL RELEVANT ARCHITECTURAL DRAWINGS, THE SPECIFICATION, AND ALL RELEVANT



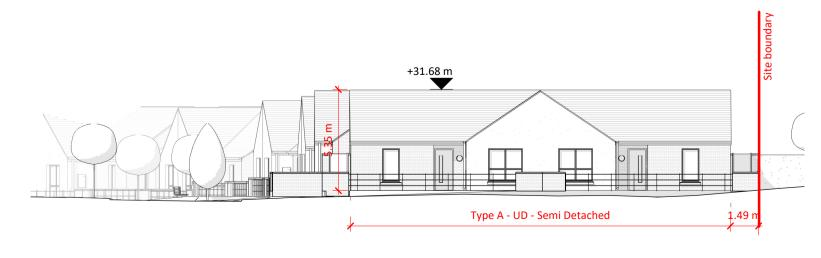


Section H-H 1:200



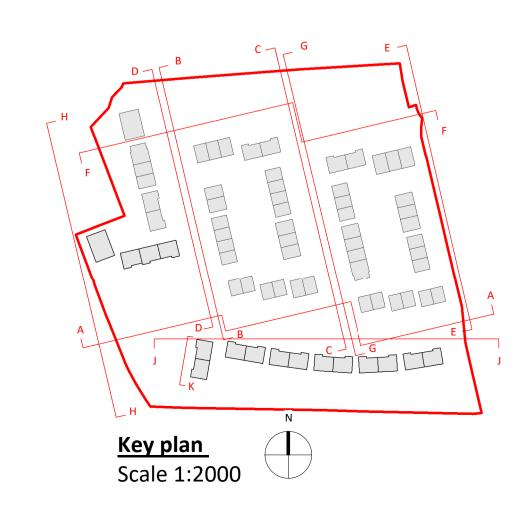


Section J-J - Coninued 1:200



Section K-K

1:200



Dimensions are in millimetres unless otherwise noted. Levels shown are relative to OS Malin Head datum.

See accompanying house type drawings for full breakdown of house internal areas, dimensions, and 1:100 plans and elevations.

Final selection of brick and render and extents of same to be agreed with Louth County Council.

Rev	Description	By	Ckd	Dat



GENERAL NOTES:

DRAWINGS.

STANDARD DETAIL DRAWINGS.

A. THIS DRAWING IS TO BE READ IN CONJUNCTION WITH ALL RELEVANT ARCHITECTURAL DRAWINGS, THE SPECIFICATION, AND ALL RELEVANT

B. THIS DRAWING IS TO BE READ IN CONJUNCTION WITH ALL RELEVANT CIVIL, STRUCTURAL, MECHANICAL AND ELECTRICAL DRAWINGS TOGETHER WITH THE SPECIFICATIONS AND SCHEDULES.

C. ALL DIMENSIONS IN MILLIMETRES. DO NOT SCALE FROM THIS

D. CONTRACTOR MUST VERIFY ALL DIMENSIONS ON SITE BEFORE SETTING OUT, COMMENCING WORK, OR PRODUCING ANY SHOP

DRAWING. USE FIGURED DIMENSIONS ONLY.

20 Cruises Street 37 Fitzwilliam Pl. V94 R6P9 D02 YT52 Ireland Ireland (Registered Office) (061) 312 249 (01) 670 7677 limerick@eml.ie dublin@eml.ie

www.eml.ie

Dunleer Housing

Louth County Council

Proposed Site Sections - Contextual Elevations 3 Stage

Section 179A

Suitability

S2 - Suitable for Information 1:200 28/03/2024 TMC

Drawing No. 3586-EML-XX-ZZ-DR-**A-2004** Project - Originator - Volume - Level - Form - Role - Number